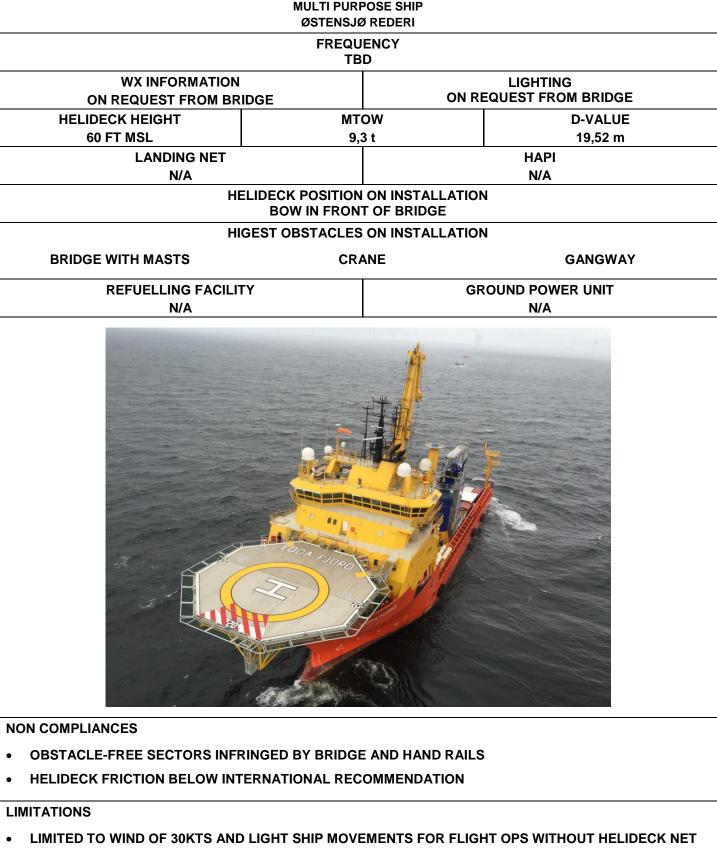


## **EDDA FJORD**

**MULTI PURPOSE SHIP** 

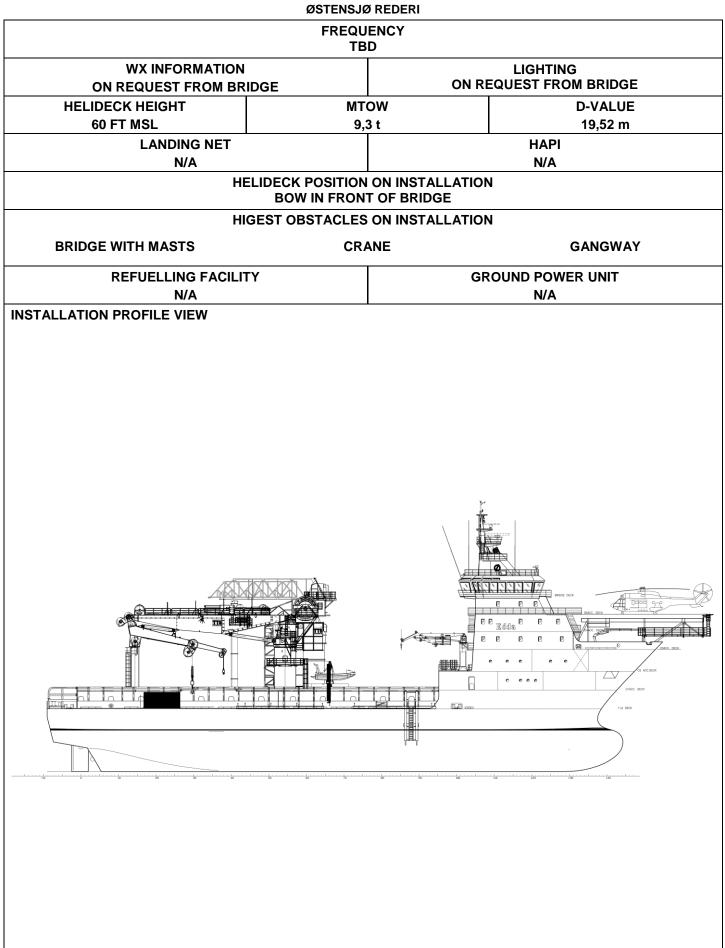


- VFR ONLY
- NIGHT FLIGHT OPS ONLY WITH ALL HELIDECK AND OBSTACLE LIGHTS FUNCTIONING AND SHIP NOT IN PROXIMITY TO COMPLEX OBSTACLE ENVIRONMENT
- **PROHIBITED LANDING HEADING SECTOR**
- **OVERFLIGHT OF SHIP / STRUCTURE PROHIBITED**



## EDDA FJORD

MULTI PURPOSE SHIP



© helidecks.de

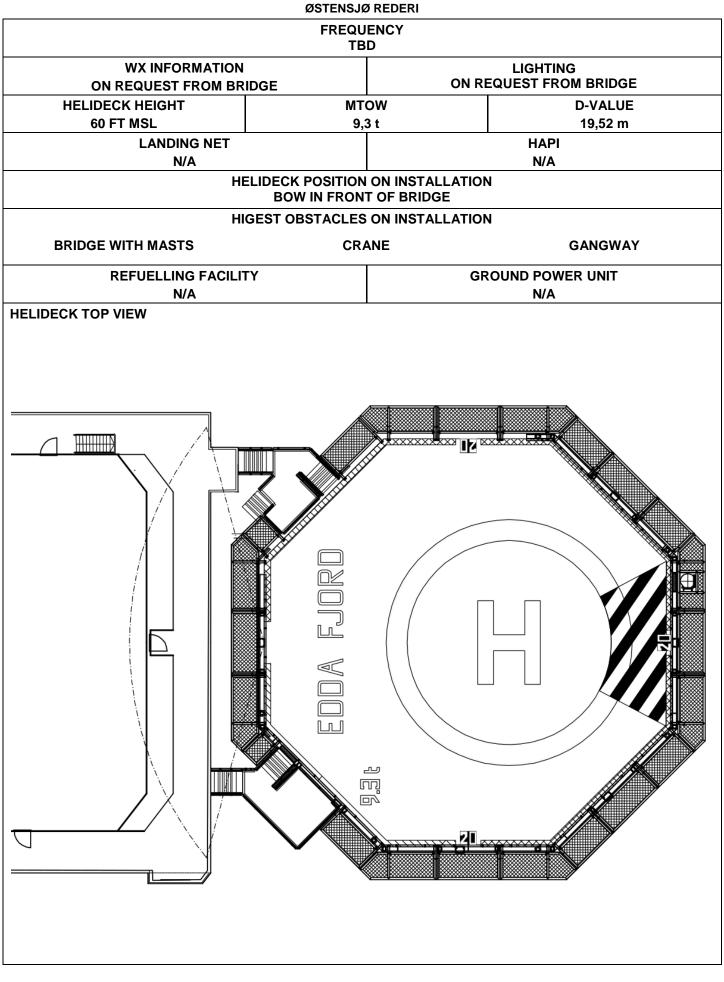
HICV2.2



page 3 of 4

## EDDA FJORD

MULTI PURPOSE SHIP



effective: 23.08.16



## EDDA FJORD

MULTI PURPOSE SHIP

ØSTENSJØ REDERI					
FREQUENCY TBD					
WX INFORMATION			LIGHTING		
ON REQUEST FROM BRIDGE			ON REQUEST FROM BRIDGE		
HELIDECK HEIGHT M		MT	OW D-VALUE		
60 FT MSL		9,5	3 t	19,52 m	
LANDING NET			HAPI		
N/A			N/A		
HELIDECK POSITION ON INSTALLATION BOW IN FRONT OF BRIDGE					
HIGEST OBSTACLES ON INSTALLATION					
BRIDGE WITH MASTS CRA		<b>NE</b>	GANGWAY		
	REFUELLING FACILITY		GROUND POWER UNIT		
N/A		N/A			
REMARKS					
•	CONTACT FREQUENCY TO BE SPECIFIED BY THE PROJECT / HELIDECK STATUS REPORT				
•	ACTUAL HELIDECK HEIGHT DEPENDENT ON SEA STATE				
•	APPROACH / DEPARTURE DIRECTION TO BE EVALUATED FROM HELIDECK STATUS REPORT				
•	PERIMETER SAFETY NET: 1.50 M				
•	NO COVER OVER EMERGENCY LADDER AND AROUND FIRE FIGHTING MONITORS NEXT TO EXITS				
•	MARKINGS AND LIGHTING IN ACCORDANCE WITH ICAO ANNEX 14 VOL. II / CAP 437				